JTS Box Number:	IFES_14
Tab Number:	29
Document Title:	GOVERNMENT GAZETTE OF THE REPUBLIC OF NAMIZIA, R0,60 - NO 368, NO 6 -
Document Date:	1992
Document Country:	NAM
Document Language:	ENG
IFES ID:	EL00100

.

+ C C 3 F 3 9 6 D - 3 2 6 D - 4 F 9 A - 9 6 3 F - B F E 6 2 F D 6 8 7 5 3 *

•

law/ NAM/1942/003/ eng



GOVERNMENT GAZETTE

OF THE

REPUBLIC OF NAMIBIA

R0,60

WINDHOEK - 3 March 1992

No. 368

CONTENTS

Page

t

PROCLAMATION

No. 6 Establishment of the boundaries of regions and Local Authorities in Namibia

PROCLAMATION

by the

PRESIDENT OF THE REPUBLIC OF NAMIBIA

No. 6

1992

ESTABLISHMENT OF THE BOUNDARIES OF REGIONS AND LOCAL AUTHORITIES IN NAMIBIA

Under the powers vested in me by Article 137(4) of the Namibian Constitution, I hereby establish in accordance with the terms of the report of the First Delimitation Commission of Namibia dated 20 June 1991 -

- (a) the boundaries of regions referred to in Chapter 12 of the Namibian Constitution as set out in the First Schedule; and
- (b) the boundaries of Local Authorities referred to in Chapter 12 of the Namibian Constitution as set out in the Second Schedule.

Given under my Hand and the Seal of the Republic of Namibia at Windhoek this 8th day of February, One Thousand Nine Hundred and Ninety-two.

Sam Nujoma President BY ORDER OF THE PRESIDENT-IN-CABINET

F Clifton White Resource Center

QĮ.

÷

FIRST SCHEDULE

BOUNDARIES OF REGIONS

REGION NO. 1: KUNENE REGION comprising:

- (a) The district of Kaokoland comprising Kaokoland Areas 1 and 2 as defined in Schedule A to Government Notice 2428 of 1972;
- (b) that part of the district of Ovambo, as defined in Schedule C to Government Notice 2428 of 1972, situated to the west of the imaginary line starting at the south-western corner beacon of the farm Quarantine Station 742 and ending at Boundary Beacon 5 on the northern boundary of Namibia;
- (c) the district of Outjo as defined in Government Notice 580 of 1973;
- (d) that part of the district of Tsumeb, as defined in Government Notice 99 of 1977, bounded as follows:

Beginning at a point where the southern boundary of the district of Ovambo intersects the western road reserve boundary of trunk road 1, section 10; thence south-eastwards along the said reserve boundary, but excluding the adjoining airfield, to a point where the said road reserve boundary intersects the northern boundary of the farm Cordonia 1067; thence westwards along the northern boundaries of and excluding the said farm and the farm Onguma 314 to the north-western corner beacon of the last-mentioned farm; thence generally southwards along the boundaries of and excluding the last-mentioned farm and the farms Vergenoeg 942, Kleinbegin 941, Leeudrink 940, Farm 858, Nadubib 1083, Heliodor 857, Obab 856, Mara 1263, Lynplaas 436, Vrede 435, Olifantslaagte 433, Nooitgedag 418 and Hestria 417 to the north-western corner beacon of the last-mentioned farm; thence north-westwards in a straight line to a point where the parallel of latitude 19°05' south intersects the meridian of longitude 16° 14' east; thence northwards in a straight line along the meridian of longitude 16° 14' east to a point where it intersects the parallel of latitude 18°30' south on the southern boundary of the said district of Ovambo; thence eastwards along the said boundary to a point where it intersects the western road reserve boundary of trunk road 1, section 10, the point of beginning;

- (e) that part of the district of Damaraland, as defined in Schedule B of Government Notice 2428 of 1972, situated to the north of the middle of the Ugab River; and
- (f) that part of the district of Swakopmund, as defined in Government Notice 2425 of 1972, which is situated to the north of the middle of the Ugab river.

F Clifton Whether and the Constant of the foundation of the characteristic streets of the constant of the cons

REGION NO. 2: OMUSATI REGION comprising the area bounded as follows:

Beginning at Boundary Beacon 5 on the northern boundary of Namibia; thence eastwards along the said boundary to a point where it intersects the middle of the Shakambebe Oshana; thence generally southwards along the middle of the said Oshana to a point where the -69500 metre y-co-ordinate line intersects the -479000 metre x-co-ordinate line on the LO 22/15 trigonometrical survey system; thence generally south-westwards in a straight line to a point where the middle of the Etaka Oshana intersects the parallel of latitude 18°02' south; thence generally south-eastwards along the middle of the said Oshana to a point where the parallel of latitude 15°30' south intersects the meridian of longitude 18°09' east; thence generally southwards in a straight line to a point where the parallel of latitude 18°39' south intersects the meridian of longitude 15°34' east on the northern boundary of the Etosha National Park as defined in Schedule 2 to the Nature Conservation Ordinance, 1975 (Ordinance 4 of 1975); thence generally westwards along the said boundary to a point where it intersects the southwestern corner beacon of the farm Quarantine Station 742; thence northwards in a straight line to Boundary Beacon 5 on the northern boundary of Namibia, the point of beginning.

REGION NO. 3: OSHANA REGION comprising the area bounded as follows:

Beginning at a point in the middle of the Shakambebe Oshana where the -69500 metre y-co-ordinate line intersects the -479000 metre x-co-ordinate line on the LO 22/15 - trigonometrical survey system; thence generally eastwards in a straight line to a point where the parallel of latitude 17°41'20" south intersects the meridian of longitude 16° east; thence southwards in a straight line to the north-eastern corner beacon of the farm Ondangwa Town and Townlands 882; thence southwards along the boundary of and including the said farm to the south-eastern corner beacon of that farm; thence southwards in a straight line to a point where the parallel of latitude 18°01' south intersects the meridian of longitude 16° east in the middle of a road running in a south-western to north-eastern direction; thence generally north-eastwards along the middle of the said road for approximately two kilometres to a point where it intersects a road running in a northern to southern direction at the intersection of the parallel of latitude 18°01'10" south and the meridian of longitude 16°00'45" east; thence generally southwards along the middle of the last-mentioned road to the trigonometrical beacon Okaruku No. 156 at the intersection of the parallel of latitude 18°13'20" south and the meridian of longitude 16°01'30" east; thence generally south-westwards along the middle of the said road to a point where the parallel of latitude 18° 18'30" south intersects the meridian of longitude 15°57' east; thence generally southwards along the middle of the said road to a point where the -101350 metre y-co-ordinate line intersects the -400000 metre x-co-ordinate line on the said survey system; thence westwards in a straight line to a point where the -400000 metre x-co-ordinate line on the said survey system intersects the middle of the Ekuma Oshana; thence generally southwards along the middle of the said Oshana to a point where the northern boundary of the Etosha National Park as defined in Schedule 2 to the Nature Conservation Ordinance, 1975 (Ordinance 4 of 1975), is

ł

intersected; thence generally westwards, southwards and westwards along the said boundary to a point where the parallel of latitude 18°39' south intersects the meridian of longitude 15°34' east; thence generally northwards in a straight line to a point where the parallel of latitude 15°30' south intersects the meridian of longitude 18°09' east in the middle of the Etaka Oshana; thence generally north-westwards along the middle of the said Oshana to a point where it intersects the parallel of latitude 18°02' south; thence generally north-eastwards in a straight line to a point where the -69500 metre y-co-ordinate line intersects the -479000 metre x-co-ordinate line on the said survey system in the middle of the Shakambebe Oshana, the point of beginning.

REGION NO. 4: OHANGWENA REGION comprising the area bounded as follows:

Beginning at a point in the middle of the Shakambebe Oshana where it intersects the northern boundary of Namibia; thence eastwards along the said boundary to a point where it intersects the meridian of longitude 18% east; thence southwards in a straight line to a point where the parallel of latitude 17°45' south intersects the said meridian; thence westwards in a straight line to a point where the parallel of latitude 17°46' south intersects the meridian of longitude 16°45'20" east; thence generally south-westwards in a straight line to a point where the parallel of latitude 17°56' south intersects the meridian of longitude 16°22' east; thence generally northwestwards in a straight line to a point where the parallel of latitude 17°41'20" south intersects the meridian of longitude 16° east; thence generally westwards in a straight line to a point where the -69500 metre y-co-ordinate line intersects the -479000 metre x-co-ordinate line on the LO 22/15trigonometrical survey system in the middle of the Shakambebe Oshana; thence generally northwards along the middle of the said Oshana to a point where it intersects the northern boundary of Namibia, the point of beginning.

REGION NO. 5: OSHIKOTO REGION comprising:

- (a) The district of Tsumeb, as defined in Government Notice 99 of 1977, but excluding that part of the said district referred to in paragraph (d) of the definition of REGION NO. 1: KUNENE REGION;
- (b) that part of the district of Ovambo, as defined in Schedule C to Government Notice 2428 of 1972, bounded as follows:

Beginning at a point where the parallel of latitude 17°41'20" south intersects the meridian of longitude 16° east; thence generally southeastwards in a straight line to a point where the parallel of latitude 17°56' south intersects the meridian of longitude 16°22' east; thence generally north-eastwards in a straight line to a point where the parallel of latitude 17°46' south intersects the meridian of longitude 16°45'20" east; thence eastwards in a straight line to a point where the parallel of latitude 17°46' south intersects the meridian of longitude 16°45'20" east; thence eastwards in a straight line to a point where the parallel of latitude 17°45' south intersects the meridian of longitude 18° east; thence southwards in a straight line to a point where it intersects the northern boundary of the said district of Tsumeb; thence generally westwards, north-westwards and westwards along the said northern boundary and the northern boundary of the said Etosha National Park to a point where it intersects the middle of the Ekuma Oshana; thence northwards along the middle of the said Oshana to a point where it intersects the -400000 metre x-coordinate line on the LO 22/15-trigonometrical survey system; thence eastwards in a straight line to a point where the -101350 metre y-coordinate line intersects the -400000 metre x-co-ordinate line on the said survey system in the middle of a road running in a northern and southern direction; thence generally northwards along the middle of the said road to a point where the parallel of latitude 18° 18'30" south intersects the meridian of longitude 15°57' east; thence generally north-eastwards along the middle of the said road to the trigonometrical beacon Okaruku No. 156 at the intersection of the parallel of latitude 18° 13'20" south and the meridian of longitude 16°01'30" south; thence generally northwards along the middle of the said road to a point where it intersects the middle of a road running in a south-western and north-eastern direction at the intersection of the parallel of latitude 18°01'10" south and the meridian of longitude 16°00'45" east; thence generally south-westwards along the middle of the last-mentioned road for approximately two kilometres to a point where the parallel of latitude 18°01' south intersects the meridian of longitude 16° east; thence northwards in a straight line to the southeastern corner beacon of the farm Ondangwa Town and Townlands 882; thence northwards along the boundary of and excluding the said farm to the north-eastern corner beacon of that farm; thence northwards in a straight line to a point where the parallel of latitude 17°41' south intersects the meridian of longitude 16° east, the point of beginning.

REGION NO. 6: OKAVANGO REGION comprising:

That part of Area 1 of the district of Kavango, as defined in Schedule D to Government Notice 2428 of 1972, situated to the west of the meridian of longitude 21° east.

REGION NO. 7: LIAMBEZI REGION comprising:

- (a) That part of Area 1 of the district of Kavango, as defined in Schedule D to Government Notice 2428 of 1972, situated to the east of the meridian of longitude 21° east;
- (b) Area 2 of the said district of Kavango as so defined; and
- (c) the district of Eastern Caprivi as defined in Government Notice 2429 of 1972.

REGION NO. 8: ERONGO REGION comprising:

- (a) That part of the district of Swakopmund, as defined in Government Notice 2425 of 1972, situated to the south of the middle of the Ugab River, but excluding that part of the said district referred to in paragraph
 (a) of the definition of REGION NO. 12: HARDAP REGION;
- (b) that part of the district of Damaraland, as defined in Schedule B to Government Notice 2428 of 1972, situated to the south of the middle of the Ugab River;

- (c) the district of Omaruru as defined in Schedule N to Government Notice R.1148 of 1972;
- (d) the district of Karibib as defined in Schedule M to Government Notice R.1148 of 1972; and
- (e) the district of Walvis Bay as defined in Government Notice 1667 of 1977.

REGION NO. 9: OTHOZONDJUPA REGION comprising:

- (a) The district of Grootfontein as defined in Schedule Q to Government Notice R.1148 of 1972;
- (b) the district of Otjiwarongo as defined in Schedule O to Government Notice R.1148 of 1972;
- (c) the district of Okahandja as defined in Schedule L to Government Notice R.1148 of 1972;
- (d) the district of Hereroland West as defined in Schedule B to Government Notice 1196 of 1970;
- (e) the district of Bushmanland as defined in Schedule C to Government Notice 1196 of 1970; and
- (f) that part of Area 1 of the district of Hereroland East, as defined in Schedule E to Government Notice 2428 of 1972, situated to the north of the middle of the northern branch of the Otjozondjou Omuramba.

REGION NO. 10: OMAHEKE REGION comprising:

- (a) The district of Gobabis as defined in Government Notice 313 of 1976;
- (b) Areas 2 and 3 of the district of Hereroland East as defined in Government Notice 322 of 1976; and
- (c) that part of Area 1 of the district of Hereroland East as defined in Schedule E to Government Notice 2428 of 1972, situated to the south of the middle of the northern branch of the Otjozondjou Omuramba.

REGION NO. 11: KHOMAS REGION comprising:

- (a) The district of Windhoek, as defined in Schedule 1 to Government Notice R.1148 of 1972 before the amendment of the boundaries of the said district by Government Notice 22 of 1989; and
- (b) that part of the district of Rehoboth, as defined in Schedule G to Government Notice R.1148 of 1972 before the amendment of the boundaries of the said district by Official Notice 92 of 1989 of the former Government of Rehoboth, bounded as follows:

Beginning at the western corner beacon of the farm Tsebris 48; thence generally south-eastwards and eastwards along the boundaries of and including the said farm and the farm Arbeidsgenot 894 to the southeastern corner beacon of the last-mentioned farm; thence generally north-eastwards along the boundaries of and including the said farm and the farms Kaalvlak 840, Kwakwas 251 and Farm 902 to the southeastern corner beacon of the last-mentioned farm; thence eastwards along the boundaries of and including the farms Stalhart 252, Naruchas 254 to the south-eastern corner beacon of the last-mentioned farm; thence generally south-eastwards along the boundaries of and including Farm 669, Farm 786 and the farm Geluk Oos to the south-western corner beacon of the last-mentioned farm; thence eastwards along the boundary of and including the last-mentioned farm to the south-eastern corner beacon of that farm; thence generally southwards along the boundaries of and including the farms Uisib 298, Sandheuwel 850, Uisib 298 and Vogelpan 297 to the south-western corner beacon of the lastmentioned farm; thence generally eastwards along the boundaries of and including the farms Kaniegab 295, Konasib 291, Danigas 289 and Eselmaanhaar 288 to the south-eastern corner beacon of the lastmentioned farm; thence generally northwards along the boundaries of and including the last-mentioned farm and the following farms: Farm 881, Riet 287, Garib 286, Farm 888 and Autabib 285 to the north-eastern corner beacon of the last-mentioned farm; thence generally westwards along the boundary of and including the last-mentioned farm to the south-eastern corner beacon of the farm Opdam 284; thence generally northwards along the boundary of and including the said farm to the north-eastern corner beacon of that farm; thence generally northeastwards and north-westwards along the boundaries of and including the farms Hatsamas Wes 283, Volmoed 720 and Stinkwater 282 to the north-eastern corner beacon of the last-mentioned farm; thence generally westwards, southwards and south-eastwards along the boundaries of and including the last-mentioned farm and the farms Waldburg 734, Blaukrans 281, Farm 882, Blaukrans 281 and Noukomab 272 to the north-eastern corner beacon of the last-mentioned farm; thence generally north-westwards along the boundaries of and including the last-mentioned farm and the farms Kudis 271, Onnaams 270, Afguns 559, Veglus 562 and Kransnek 269 to the eastern corner beacon of the last-mentioned farm; thence generally north-eastwards, northwards, westwards, south-westwards and westwards along the boundaries of and including the last-mentioned farm and the farm Kranzneus 219 to the north-western corner beacon of the last-mentioned farm; thence generally southwards along the boundaries of and including the lastmentioned farm and the farms Verdruk 268 and Groot Aub 267 to the western corner beacon of the last-mentioned farm; thence eastwards, generally south-eastwards, south-westwards and southwards along the boundaries of and including the last-mentioned farm and the farms Nabitsaus 263 and Nauaspoort 261 to the western corner beacon of the last-mentioned farm; thence generally southwards and westwards along the boundaries of and including the farm Naruchas 254 to the northwestern corner beacon of the last-mentioned farm; thence generally northwards along the boundaries of the farms Platsand 451 and Kamzwas 253 to the north-eastern corner beacon of the last-mentioned farm; thence generally south-westwards along the boundary of and including the last-mentioned farm to the north-western corner beacon of that farm; thence generally northwards and south-westwards along the boundaries of and including the following farms: Farm 775, Nineis Noord 911, Nineis Wes 583 and Gurumanas Oos 306 to the northwestern corner beacon of the last-mentioned farm; thence generally north-westwards, south-westwards and south-eastwards along the boundaries of and including the farm Gurumanas Wes 241 to the southwestern corner beacon of that farm; thence generally south-westwards and south-eastwards along the boundaries of and including the farms Schimmingsrus 896 and Fyndraai 250 to the south-western corner beacon of the last-mentioned farm; thence generally south-westwards along the boundaries of and including the farm Tsebris 48 to the western corner beacon of that farm, the point of beginning.

REGION NO. 12: HARDAP REGION comprising:

(a) That part of the district of Swakopmund, as defined in Government Notice 2425 of 1972, bounded as follows:

Beginning at a point where the paralel of latitude 23°33' south intersects the coastline of the Atlantic Ocean approximately 22 kilometres south of the Auchab Water Hole at Sandwich Harbour; thence eastwards in a straight line to a point on the southern bank of the Kuiseb River due south of the Natab Water Hole situated in the said river; thence generally eastwards along the southern bank of the said river to a point due south of the Hudaob Water Hole situated in that river; thence eastwards in a straight line to the trigonometrical beacon DIAR2 at the intersection of the parallel of latitude 23°47'38" south and the meridian of longitude 15°44'34" east, thence generally southwards in straight lines between the following trigonometrical beacons:

DIAR2 at the intersection of the parallel of latitude 23°47'38" south and the meridian of longitude 15°44'34" east;

DIAR3 at the intersection of the parallel of latitude 24° 3'23" south and the meridian of longitude 15° 42'48" east;

DIAR4 at the intersection of the parallel of latitude 24°15'14" south and the meridian of longitude 15°41'40" east;

DIAR5 at the intersection of the parallel of latitude 24°25'23" south and the meridian of longitude 15°41'29" east;

DIAR6 at the intersection of the parallel of latitude 24° 35'4" south and the meridian of longitude 15° 39'28" east;

DIAR7 at the intersection of the parallel of latitude 24°47'39" south and the meridian of longitude 15°43'32" east;

thence generally southwards in a straight line to a point where the parallel of latitude 25° south intersects the straight line between the trigonometrical beacons DIAR7 at the intersection of the parallel of latitude $24^{\circ}47'39''$ south and the meridian of longitude $15^{\circ}43'32''$ east and DIAR8 at the intersection of the parallel of latitude $25^{\circ}06'27''$ south and the meridian of longitude $15^{\circ}47'57''$ east; thence westwards in a straight line along the parallel of latitude 25° south to a point where it

intersects the coastline of the Atlantic Ocean; thence generally northwards along the said coastline to a point where it intersects the parallel of latitude 23°33' south approximately 22 kilometres south of the Auchab Water Hole at Sandwich Harbour, the point of beginning;

- (b) the off-shore island commonly known as Hollandsbird Island;
- (c) the district of Maltahöhe, as defined in Schedule E to Government Notice R.1148 of 1972 before the amendment of the boundaries of the said district by Government Notice 22 of 1989;
- (d) the district of Mariental, as defined in Schedule F to Government Notice R.1148 of 1972 before the amendment of the boundaries of the said district by Government Notice 22 of 1989; and .
- (e) the district of Rehoboth, as defined in Schedule G to Government Notice R.1148 of 1972 before the amendment of the boundaries of the said district by Official Notice 92 of 1989 of the former Government of Rehoboth, but excluding that part of the said district referred to in paragraph (b) of the definition of REGION NO. 11: KHOMAS REGION.

REGION NO. 13: KARAS REGION comprising:

- (a) The district of Lüderitz as defined in Schedule D to Government Notice R.1148 of 1972;
- (b) the district of Bethanie as defined in Schedule C to Government Notice R.1148 of 1972;
- (c) the district of Keetmanshoop as defined in Schedule B to Government Notice R.1148 of 1972;
- (d) the district of Karasburg as defined in Schedule A to Government Notice R.1148 of 1972;
- (e) the bed of the northern half of the Orange River; and
- (f) the off-shore islands of Namibia situated between the parallel of latitude 25° south and the mouth of the Orange River.

SECOND SCHEDULE

BOUNDARIES OF LOCAL AUTHORITIES

- 1. Aranos comprising the area, the boundaries of which are defined in the Schedule to Proclamation 9 of 1978.
- 2. Ariamsvlei comprising the area, the boundaries of which aref re-defined in Proclamation 27 of 1980.
- 3. Aris comprising the area, the boundaries of which are defined in the Schedule to Proclamation 6 of 1981.

- 4. Aroab comprising the area, the boundaries of which are re-defined in the Schedule to Proclamation 22 of 1979.
- 5. Aus comprising the area, the boundaries of which are defined in the Schedule to Proclamation 28 of 1980.
- 6. Bethanie comprising the area, the boundaries of which are defined in the Schedule to the repealed Proclamation 4 of 1946.
- 7. Gobabis comprising the area, the boundaries of which are defined in the Schedule to Proclamation 19 of 1955.
- 8. Gochas comprising the area, the boundaries of which are defined in the Schedule to the repealed Proclamation 40 of 1958.
- 9. Grootfontein comprising the area, the boundaries of which are redefined in the Schedule to Proclamation 11 of 1977.
- 10. Grünau comprising the area, the boundaries of which are defined in Proclamation 30 of 1975.
- 11. Hentiesbaai comprising the area, the boundaries of which are defined in the Schedule to Proclamation 46 of 1971.
- 12. Kalkfeld comprising the area, the boundaries of which are defined in the Schedule to Proclamation 11 of 1978.
- 13. Kalkrand comprising the area, the boundaries of which are defined in Proclamation 29 of 1980.
- 14. Kamanjab comprising the area, the boundaries of which are defined in the Schedule to Proclamation 46 of 1971.
- 15. Kappsfarm comprising the area, the boundaries of which are defined in the Schedule to Proclamation 7 of 1981.
- 16. Karasburg comprising the area, the boundaries of which are defined in the Schedule to Proclamation 37 of 1947.
- 17. Karibib comprising the area, the boundaries of which are defined in the Schedule to Proclamation 71 of 1971.
- 18. Keetmanshoop comprising the area, the boundaries of which are redefined in the Schedule to Proclamation 46 of 1969.
- 19. Koës comprising the area, the boundaries of which are defined in the Schedule to the repealed Proclamation 12 of 1957.
- 20. Leonardville comprising the area, the boundaries of which are defined in the Schedule to the repealed Proclamation 68 of 1955.
- 21. Lüderitz comprising the area, the boundaries of which are defined in the Schedule to Proclamation 18 of 1978.
- 22. Maltahöhe comprising the area bounded as follows:

Beginning at the north-eastern corner beacon of the farm Namseb 24; thence north-eastwards and eastwards along the boundaries of and excluding the said farm and the farms Glückauf 34 and Odette 33 to the south-eastern corner beacon of the last-mentioned farm; thence southwards along the boundary of and excluding the farm Sandpforte 36 to the north-western corner beacon of the farm Karichab 39; thence westwards, southwards, westwards and north-westwards along the boundaries of and excluding the last-mentioned farm and the farms Kachauchab 40 and Daweb 43 to the north-western corner beacon of the last-mentioned farm; thence northwards along the boundary of and excluding the farm Nameb 24 to the north-eastern corner beacon of the said farm, the point of beginning.

This area is indicated on General Plan No. A.539/1957 of Maltahöhe Townlands 35, Registration Division P.

- 23. Mariental comprising the area, the boundaries of which are re-defined in the Schedule to Proclamation 24 of 1966.
- 24. Noordoewer comprising the area, the boundaries of which are defined in the Schedule to Proclamation 7 of 1980.
- 25. Okahandja comprising the area, the boundaries of which are re-defined in the Schedule to Proclamation 66 of 1961.
- 26. Okakarara comprising the area, the boundaries of which are indicated on diagram No. A.894/90 as set out in Annexure 1.
- 27. Omaruru comprising the area, the boundaries of which are re-defined in the Schedule to Proclamation 48 of 1972.
- 28. Omitara comprising the area, the boundaries of which are defined in Proclamation 3 of 1971.
- 29. Ondangwa comprising the area, the boundaries of which are indicated on diagram No. A.64/91 as set out in Annexure 2.
- 30. Ongwediva comprising the area, the boundaries of which are indicated on diagram No. A.66/91 as set out in Annexure 3.
- 31. Opuwo comprising the area, the boundaries of which are indicated on diagram No. A.165/91 as set out in Annexure 4.
- 32. Oshakati comprising the area, the boundaries of which are indicated on diagram No. A.65/91 as set out in Annexure 5.

- 33. Otavi comprising the areas, the boundaries of which are defined in the Schedule to Proclamation 41 of 1958 and Government Notice 46 of 1959.
- 34. Otjiwarongo comprising the area, the boundaries of which are redefined in the Schedule to Proclamation 12 of 1977.
- 35. Outjo comprising the area, the boundaries of which are re-defined in the Schedule to Proclamation 92 of 1970.
- 36. Rehoboth comprising the area, the boundaries of which are indicated on diagram No. A.234/73 as set out in Annexure 6.
- 37. Stampriet comprising the area, the boundaries of which are defined in the Schedule to Proclamation 13 of 1978.
- 38. Summerdown comprising the area, the boundaries of which are defined in Proclamation 23 of 1979.
- 39. Swakopmund comprising the area, the boundaries of which are redefined in Proclamation AG. 9 of 1990.
- 40. Tsumeb comprising the area, the boundaries of which are re-defined in the Schedule to Proclamation 31 of 1980.
- 41. Usakos comprising the area, the boundaries of which are re-defined in the Schedule to Proclamation 31 of 1961.
- 42. Warmbad comprising the area, the boundaries of which are defined in the Schedule to Proclamation 26 of 1980.
- 43. Windhoek comprising the area, the boundaries of which are defined in paragraphs (1)(b) and (2)(b) of Proclamation AG. 14 of 1988.
- 44. Witvlei comprising the area, the boundaries of which are defined in the Schedule to Proclamation 25 of 1980.
- 45. Wlotzkasbaken comprising the area, the boundaries of which are defined in Proclamation 45 of 1972.

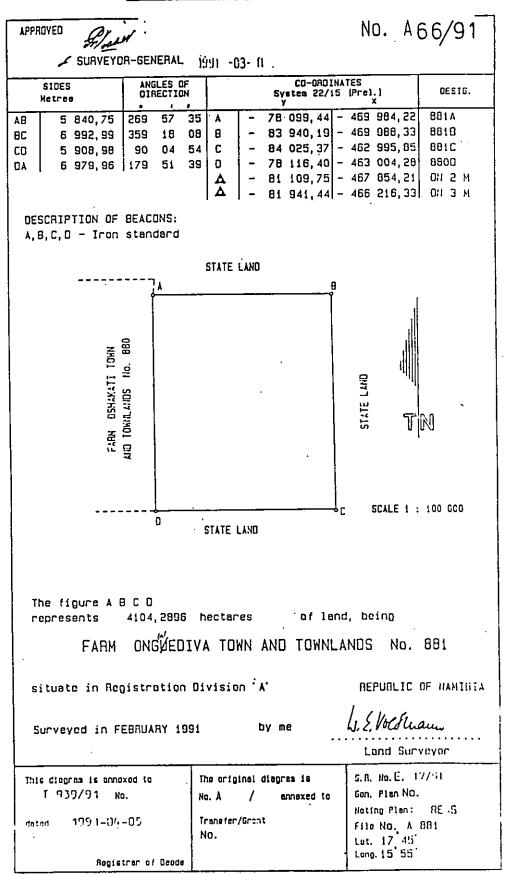
ŧ

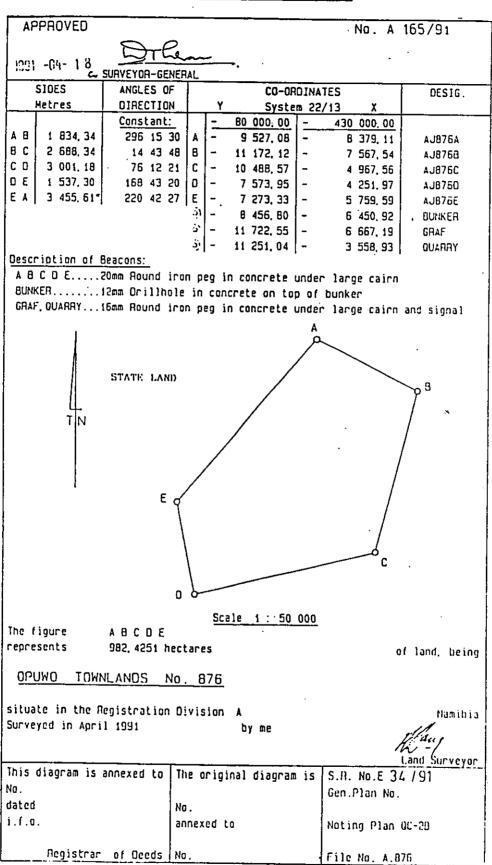
		ANNEXURE	<u>1 : OKA</u>	<u>KARARA</u>	
	•	RILLAN '		No. A 894/9	90
	SIDES Metres	ANGLES OF DIRECTION	CO-ORDI	INATES em 22/17 x	DESIG.
АЛ РС СD DE СГ ГС СЛ Ан СЭ	3 923,59 2 434,62 3 384,99 865,03 86,44 5 483,05 1 975,00 3 160,85 680,00	237 46 59 254 43 38 342 20 19 32 42 38 69 28 20 83 44 32 159 21 19 159 21 19 339 21 19 0CSCR1	A -43 (181,70 R -46 401,20 C -46 749,84 D -49 776,82 E -49 309,36 F -49 228,41 G -43 770,03 H -41 960,22 J -44 017,78 Δ -50 491,70 PTION OF BEACONS Iron standard in the sta	- 157 930,22 - 154 704,78 - 153 976,93 - 153 946,62 - 153 348,96 - 158 173,76 - 152 712,63 - 157 433,90 - 156 725,90	
Nk and konde	90- 2 No 329 x	н В Ка	20 mm Iron peg in ill slæeper in cond iler tube. B		st. *.
τr	l Hamakari	A	G J WATERBERG	F EAST RESERVE N	5 D E E 10. 341
T 1 - 1	ligure A B C D		SCALE 1 : 75 00	0 -	
	1. 1. 987,68			- -	of land, being
		ARA TOWNLANDS ation Divisio	•		A
Surv	eyed in Docomt	ier 1990	by me	La	e. Land Surveysi
This	diagram is annesa T 898/91 _N		e original diagram is o.	S.R. No. £16.2/	(90
	1001 04 0		anifer/Grant		1G-S
dale		21:	n.	file Ha. D Lat 20° 30	5/7

APPROYED NO. A 64/91 G/s J SURVEYOR-GENERAL 1991 -02- 2/ ANGLES OF DIRECTION SIDES CO-ORDINATES System 22/15 (Prel.) Ketree DESIG. AB 7 002, 37 269 30 98 976, 57 - 457 943, 19 47 A A288 80 9 016,25 359 54 55 8 - 105 978,68 - 458 002,70 8828 СО 3 025,84 89 03 38 C - 105 992,03 - 448 986,46 882C 0E 6 433,73 141 35 27 0 - 102 966, 59 - 448 936, 84 8850 - 98 969,49 - 453 978,27 - 103 436,76 - 452 702,18 E٨ 3 964,93 180 06 08 E 882E Δ 0140 Δ - 101 352,59 - 455 342,40 OND AUX DESCRIPTION OF BEACONS: A, 8, C, D, E - Iron standard OND - Hole in roof of reservoir OND AUX - Concrete piller A STATE LAND STATE LAND STATE C (ang LAND STATE ε Ð SCALE 1 : 100 000 The figure A B C D E represents 5323,1765 hectares of land, being FARM ONDANGWA TOWN AND TOWNLANDS No. 882 REPUBLIC OF NAMIDIA situate in Registration Division 'A' . W. E. Volonam Surveyed in FEBRUARY 1991 bv me Land Surveyor This diagram is ennexed to The original diagram is S.R. No.E. 16/01 No. 1941/94 No. A Sen. Plan No. 1 annexed to Noting Plun; RE-S doted. 1991-04-05 Transfer/Grant File No. A 882 Let: 17 56 No. Lang. 15' 58' Registrer of Geods

ANNEXURE 2 : ONDANGWA







ANNEXURE 4 : OPUWO

...

					<u> </u>						
APPF	IOVED Plan	х м -						N	0.	A (65/91
	- SURVEYO	R-GENERAL	1991	-03- Q	í						•
	SIDES Hatres	ANGLES OF DIRECTION				CO-0R(em 22,					DESIG.
	1 933,74 7 048,37 521,02 6 979,96 5 732,28 3 805,00 3 026,76 ESCRIPTION OF	219 52 269 54 6 12 359 51 89 45 140 33 179 05	10 A 22 B 20 C 39 D 24 E 24 F 15 G A A	- 7 - 7 - 7 - 7 - 7 - 6	9 8 1 1 8 1 8 0 8 1 2 3 9 9 4 5	67,79 07,40 55,70 99,4 16,40 84,19 15,99 15,99 16,99	0 - 6 - 4 - 9 - 9 - 9 -	470 470 469 463 462 465 468	490, 502, 984, 004, 979, 980, 925,	65 19 22 28 93 13 28	OS £ M
	0,0,0,0,0,0,7,0	- 11011 500									
	STATE LAND	1 	STATE L						L RAHN UNGUEULY, IUNH	ALE	1 : 100 000
F STATE LAND E The figure A B C D E F G represents 5703,0061 hectares of land, being											
	FARM OS	HAKATI 1	IOWN AI	ND TO	WN	LAND)S	Na.	88	30	
s	situate in Registration Division 'A' REPUBLIC OF NAMIDIA										
Surveyed in FEBRUARY 1991 by me Lift Church Land Surveyor											
T9	diegnes is ennox 140734 No. a 1994-04-0	5 ⁻	The origi No. A Transfer/ No.	/				Gon. Natin Filo Lot.	No.E. Pian I 9 Pian No. 17 4 15 5	No. 1: R A 8 15	٤-5
1	Aegist	rer of Geode					•			~	

ANNEXURE 5 : OSHAKATI

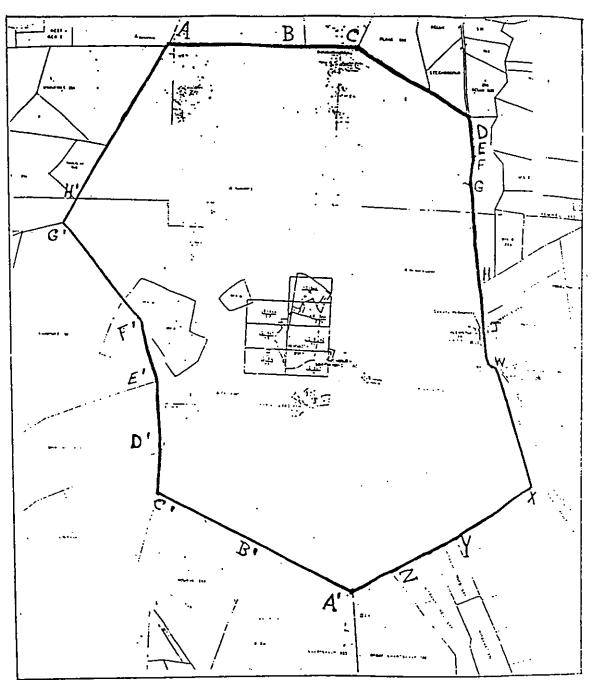
ANNEXURE 6 : REHOBOTH

Landmoter-Gonorkal. 1/10/73.

Nr.A 234/73

Rierdie diagram bevat 5 Velle.

SIE RIGTINGS- KOSRDINATE Keters HOEKE Stelsel 22/17 o'" T X	Ben.					
AB $8436, 34$ 269 15 06 A $+$ $292, 46$ $+129534, 25$ BC $2850, 53$ 269 15 07 B $ 8143, 16$ $+129424, 08$ CD $7604, 54$ 298 39 37 C $ 10993, 45$ $+129386, 86$ DE $2323, 67$ 349 14 30 D $ 17666, 27$ $+133034, 11$ EF $241, 55$ 356 40 56 E $ 18100, 02$ $+135316, 94$ FC $1335, 43$ 4 09 55 F $ 18114, 00$ $+135558, 09$ CH $5706, 90$ 352 09 25 O $ 18017, 00$ $+136889, 99$ HJ $2427, 06$ 352 09 37 H $ 18795, 76$ $+142543, 51$ JK $40, 00$ 82 10 1J $ 19126, 82$ $+144947, 89$ KL $275, 24$ 352 09 40 K $ 19087, 19$ $+144973, 34$ LM $169, 60$ 82 09 55 L $ 19124, 73$ $+145226, 01$ χ M $282, 97$ 352 09 50 H $ 18995, 29$ $+1455249, 13$ κ O $169, 62$ 262 10 N $ 18995, 29$ $+1455249, 13$ κ O $169, 62$ 262 10 N $ 18995, 79$ $+145548, 15$ Γ M $282, 97$ 352 <t< td=""><td>5351 5350 Reh.Fläch. 5083 5344 5346 5347 5143 5159 5145 5158 5147 5158 5147 5159 5151 5150 5165 5167 5168 5167 5168 5174 5185 5164 5261 5260 5578 5533 5537 5536 3472 3475</td></t<>	5351 5350 Reh.Fläch. 5083 5344 5346 5347 5143 5159 5145 5158 5147 5158 5147 5159 5151 5150 5165 5167 5168 5167 5168 5174 5185 5164 5261 5260 5578 5533 5537 5536 3472 3475					
H'A'6733,42 210 20 54 H' + 3694,55 +135344,99	3477 5401					
Die figuur A-B-C-D-E-F-G-H-J-K-L-M-N-O-P-Q-R-S-T-U-V-W- -D'-E'-F'-G'-H'-A uitaluitende figure a-b-c-d, e-f-j-k	X-Y-Z-A'-B'-C'					
	en I-g-n-j					
stel voor 59 207,7819 Hektaar grond, synde						
die plaas <u>REHOBOTH DORPSCROND No. 30</u>	02 geleë					
in die <u>Registrasie-afdeling "M</u> " Suidwes-Afrika.						
Vervaardig kragtens artikel 39 van wet 9 van 1927.						
Hierdie kaart is geheg aan #.S. NR. E115/71						
Nr. Alg. Pl	مدا					
gedateer Noteers	Noteerplan LG-1					
REGISTRATEUR van AKTES. Lêer Nr	4302					





. .

Printed by and obtainable from WINDHOEK PRINTERS & PUBLISHERS (PTY) LTD. P.O. Box 1707 — Windhoek 9000 — Namibia